Squares + Streets Plans



What is Comprehensive Planning?

Comprehensive Planning is **planning that works to achieve city wide goals in partnership with other city departments** i.e. mayor's office of housing, department of transportation, and parks and environment





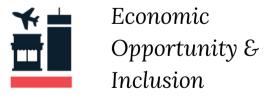















How do comprehensive planning processes and zoning reform work together?

Updated zoning options that align with **what already exists that we want to maintain and grow** as well **the goals we have for future generations** becomes a **helpful tool** to implement what we learn from comprehensive planning processes!







Squares + Streets Planning Process



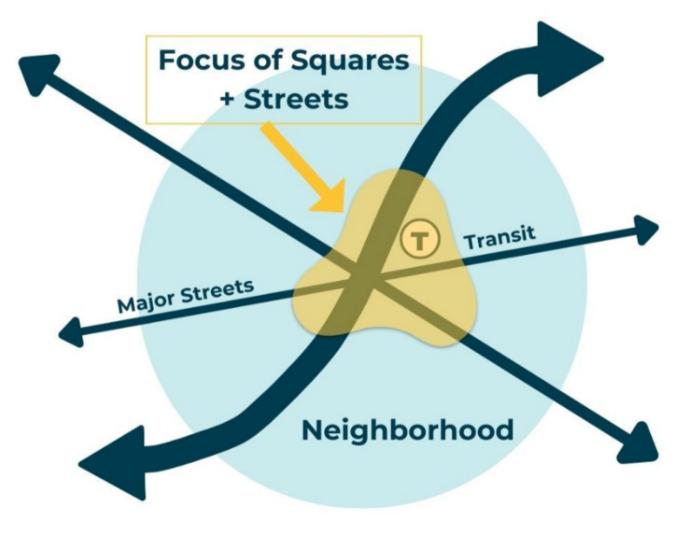


Small and Specific Areas



Boston's Neighborhood Commercial Centers

- Areas within 5-10 min walk of major transportation assets
- Existing activity hubs
 - Main Streets districts
 - Major civic anchors
 - Streets with clusters of existing commercial uses





Focused 6-9 Month Process



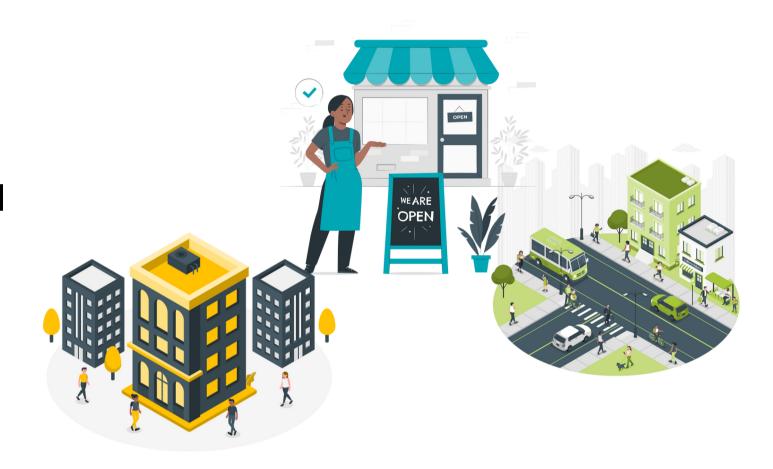




Action Oriented Plans



- Partnerships with other City of Boston departments to align planning with implementation pathways that are achievable within 10 years:
 - Programs and funding to promote and preserve small businesses, affordable housing, and arts and culture
 - Public space projects to address transportation, climate change, etc.
 - Plans for city-owned parcels
- **Updated zoning** to support housing, healthy business districts, and access to community resources





Design Vision



Boston Design Vision







Next Steps

- 1. Share your thoughts on the draft Squares + Streets zoning updates on our **Public Comment Form** at **bostonplans.org/squares!**
- 2. Attend Upcoming Zoning Reform Office Hours/Public Meetings
- 3. Ask Us About Attending Your Neighborhood Association Meeting
- 4. Email to Contact if Questions: squaresandstreets@boston.gov
- 5. Sign-up for Our Newsletter to Stay Up to Date!