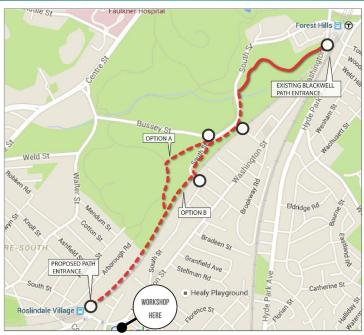


PROPOSED WALK/BIKE PATH



PROPOSED PATH CONCEPT

0

Improved Access Point

Existing Biking and Walking Path (Blackwell Path)

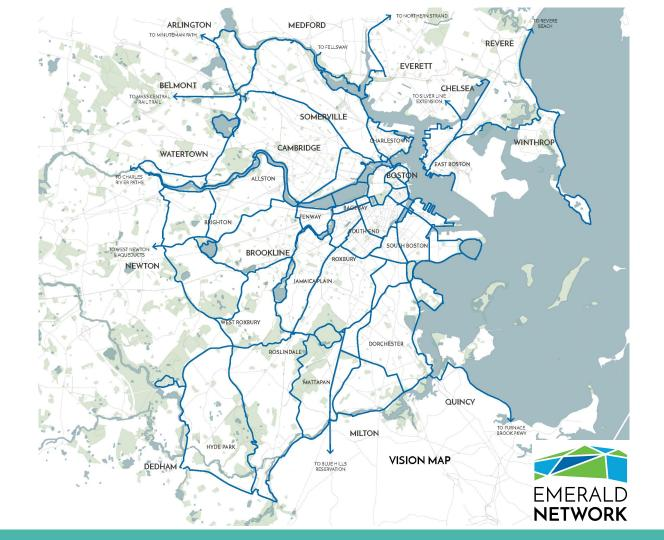
Pro

Proposed Biking and Walking Path

Option A: proposed Blackwell Path Extension along South St, along a portion of Peters Hill Rd Option B: proposed Blackwell Path Extension to end of South St, up hill, next to the rail tracks

For more information visit:

www.emeraldnetwork.info/arboretum_gateway_path www.walkuproslindale.org/weblog/2015/10/10/the-rozzie-arboretum-gateway-path/



Workshop Goals

Broaden Community Discussion about the path concept

Document local knowledge & expertise

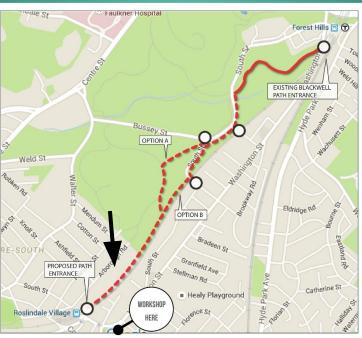
Document technical knowledge

Visual Site Overview



https://youtu.be/ifsnc9LqERY

PROPOSED WALK/BIKE PATH



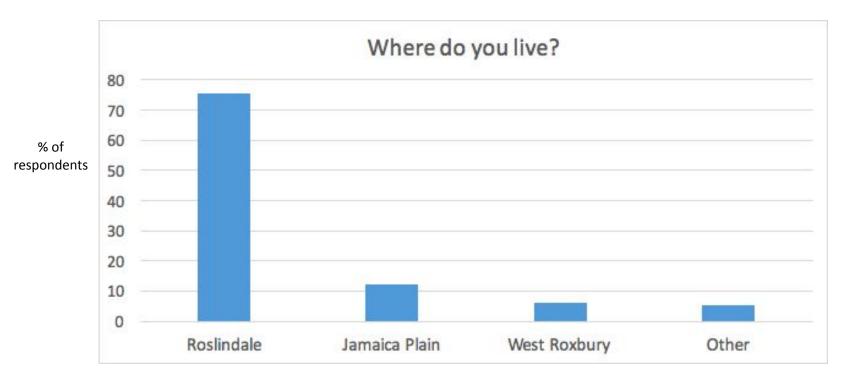
PROPOSED PATH CONCEPT

Improved Access Point

Existing Biking and Walking Path (Blackwell Path)

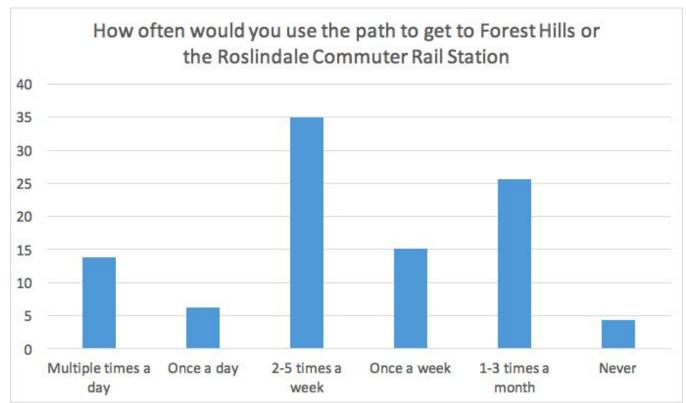
Proposed Biking and Walking Path Option A: proposed Blackwell Path Extension along South St, along a portion of Peters Hill Rd Option B: proposed Blackwell Path Extension to end of South St, up hill, next to the rail tracks

Preliminary Survey Results - 651 Participants



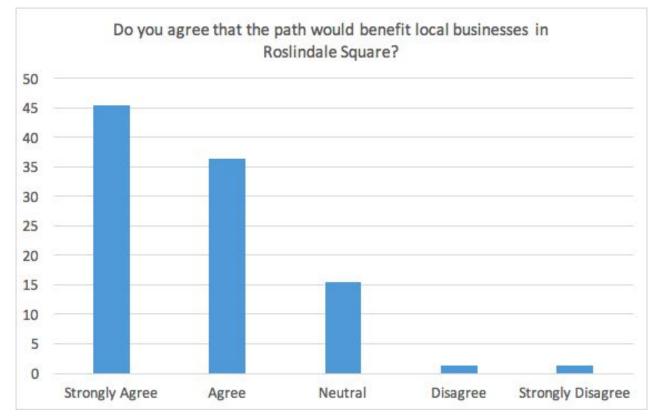
Preliminary Survey Results

70% of commuters would use the path at least once a week.



Preliminary Survey Results

82% of respondents who live or work in Roslindale agree that the path would benefit local businesses.





Tentative Timeline

- 1. Community Engagement 🖈
- 2. Tufts Strategic Advocacy Report June
- 3. Feasibility Study/Concept Design Summer
- 4. Ownership Agreement
- 5. Design, Funding, & Permitting
- 6. Construction

Breakout Discussion Topics 6:45-7:30

- Asset & Needs Mapping
- Path Design
- Implementation
- Outreach Strategy